

May 25, 2010

Ms. Kimberly D. Bose, Secretary Federal Energy Regulatory Commission 888 First St. N.E. Washington, DC 20426

RE: Federal Energy Regulatory Commission's Spokane River Project, (FERC Project No. 2545) License Article 418 Spokane River Interpretation and Education Plan

Dear Secretary Bose:

On June 18, 2009 the Federal Energy Regulatory Commission (FERC) issued a new license for the Spokane River Hydroelectric Project, FERC Project No. 2545. Article 418 of the License requires Avista to develop and implement a Spokane River Interpretation and Education Plan.

The enclosed Spokane River Interpretation and Education (Plan) was developed in accordance with Article 418. The intent of the Plan is to meet License requirements, facilitate a Project-wide approach to interpretation and education, and provide FERC, Avista, and its stakeholders with one primary point-of-reference for Project related interpretation and education measures.

The FERC License requires Avista to consult with the Idaho Department of Fish and Game, Idaho Department of Parks and Recreation, Idaho State Historic Preservation Office, U.S. Fish and Wildlife Service, U.S. Bureau of Land Management, Washington Department of Fish and Wildlife, Washington State Parks and Recreation Commission, Washington Department of Natural Resources and the Washington State Historic Preservation Office, during the development of the enclosed Plan. Though not required by the License, Avista also requested comments from the Post Falls Parks and Recreation Department, Kootenai County Parks and Waterways, and the U.S. Forest Service for comments on the Plan.

With this, Avista is submitting the enclosed Plan to FERC for approval. Upon FERC's approval Avista will begin implementing the Plan as appropriate. Please feel free to contact me if you have any questions or wish to discuss the Plan. I can be reached at (509) 495-4998.

Sincerely,

Elvin "Speed" Fitzhugh

Speed Fitchingh

Spokane River License Manager

Enclosure

Allyson Brooks, Washington State Historic Preservation Office cc: Tom Ernsberger, Washington State Parks and Recreation Janet Gallimore, Idaho State Historical Society Chris Guidotti, Riverside State Park Ranger Station Bryan Helmich, Idaho Fish & Game Nancy Merrill, Idaho Department of Parks and Recreation Mark Miller, U.S. Fish and Wildlife Service Suzi Pengilly, Idaho State Historic Preservation Office Claire Piner, U.S. Forest Service Doug Robison, Washington Department of Fish and Wildlife Brett Walker, Department of Natural Resources Kent Wellner, U.S. Forest Service Nick Snyder, Kootenai County Parks and Waterways Dave Fair, Post Falls Parks and Recreation Brian White, U.S. Bureau of Land Management David White, Idaho Department of Parks and Recreation Rob Whitlam, Washington State Historic Preservation Office

CERTIFICATE OF SERVICE

I hereby certify that I have this day served the **Spokane River Interpretation and Education Plan** on the Idaho Department of Fish and Game, Idaho Department of Parks and Recreation, Idaho

State Historic Preservation Office, U.S. Fish and Wildlife Service, U.S. Bureau of Land Management,

Washington Department of Fish and Wildlife, Washington State Parks and Recreation Commission,

Washington Department of Natural Resources and the Washington State Historic Preservation Office in

compliance with Ordering Paragraph J of the Spokane River Project FERC License (P-2545).

Allyson Brooks WA State Historic Preservation Office 1063 South Capitol Way, Suite 106 Olympia WA 98501

Tom Ernsberger Washington State Parks and Recreation 270 9th St., N.E., Suite 200 East Wenatchee, WA 98802

Janet Gallimore Idaho State Historical Society 210 Main Street Boise, ID 83702

Chris Guidotti Riverside State Park Ranger Station 9711 Charles Road Nine Mile Falls, WA, 99026

Bryan Helmich Idaho Fish & Game 2885 W. Kathleen Ave. Coeur d'Alene, ID 83815

Nancy Merrill Idaho Department of Parks and Recreation 5657 Warm Springs Ave. Boise, ID 83716

Mark Miller U.S. Fish and Wildlife Service 11103 E. Montgomery Drive, Suite 2 Spokane, WA 99206

Dated this 25 day of May, 2010

Suzi Pengilly Idaho State Historic Preservation Office 210 Main Street Boise, ID 83702

Doug Robison Washington Department of Fish and Wildlife 2315 N. Discovery Place Spokane Valley, WA 99216

Brett Walker Department of Natural Resources 225 S. Silke Road Colville, WA 99114

Brian White U.S. Bureau of Land Management 3815 Schreiber Way Coeur d'Alene, ID 83815

David White Idaho Department of Parks and Recreation 2885 Kathleen Ave., Suite 1 Coeur d'Alene, ID 83815

Rob Whitlam WA State Historic Preservation Office 1063 South Capitol Way, Suite 106 Olympia, WA 98501

Cherie Hirschberger Avista Corporation 1411 E. Mission Ave. Spokane, WA 99202

AVISTA CORPORATION

INTERPRETATION AND EDUCATION PLAN

LICENSE ARTICLE 418

Spokane River Hydroelectric Project FERC Project No. 2545

Prepared by:

REC Resources

May 25, 2010

Contents

Introduction	1
Plan Purpose	1
Interpretation and Education	2
Project Area Description	2
Planning Process	3
Plan Organization	4
I&E Themes and Implementation Measures	5
Bald Eagles	5
Fisheries	7
Ice Age Floods	10
Water Quality	11
History	13
Boating Safety and Regulations	16
Recreation Opportunities	18
Media Standards	20

Appendix A: FERC License Requirements Related to I&E

Appendix B: Agency Comments and Avista's Responses

Introduction

Plan Purpose

This plan provides guidance to Avista Utilities (Avista) and other land managers on interpretation and education (I&E) development related to Avista's Spokane River Hydroelectric Project. The Spokane River Hydroelectric Project (Project) consists of five hydroelectric developments (HEDs)—the Post Falls HED in Idaho and the Upper Falls,

Monroe Street, Nine Mile, and Long Lake HEDs in Washington. The Project is licensed by the Federal Energy Regulatory Commission (FERC) as Project Number 2545.

A primary objective of this Interpretation and Education Plan (Plan) is to provide I&E recommendations that when implemented, will increase the public's understanding and appreciation of natural and historical resources, enhance their experiences, inform them of recreation opportunities, and increase their safety and enjoyment. In many



cases, the Plan's measures will also help conserve and protect fishery and wildlife resources, as well as historic properties, by educating the public and increasing their awareness of these resources.

The FERC license for the Project (License), issued to Avista on June 18, 2009, contains several provisions related to I&E (*Appendix A*):

- **Article 418** requires this Plan and specifies a number of themes.
- **Article 408** requires an education and outreach plan related to the Spokane River rainbow trout fishery, and **Article 409** requires an education and outreach program related to the Coeur d'Alene Lake trout fishery.
- Article 410 and Appendix D, Condition 7 require education programs related to invasive aquatic weeds for non-tribal waters and Reservation waters, respectively, on the Coeur d'Alene Lake system. Appendix B, Condition 5.3(E) suggests including education measures related to invasive aquatic weeds as part of a Lake Spokane aquatic weed management program.

This Plan includes information about all I&E activities required by the License. Combining the various I&E elements in one planning document facilitates a comprehensive, systematic approach and provides FERC, Avista and its stakeholders with one primary point-of-reference for I&E activities. Education and outreach specifically related to fisheries (License Articles 408 and 409) and aquatic weed management (License Article 410 and Appendices B and D) are referenced in this Plan, but are included elsewhere as components in other, separate FERC submittals.

This Plan is the first phase of I&E development and is intended to provide sufficient detail to guide the later creation of I&E messages and on-the-ground implementation. Many measures will be implemented as recreation facilities are developed and/or enhanced in accordance

with the Project's Recreation Plan. A number of I&E measures, which were designed after issuance of the License and in accordance with development of this Plan, have already been implemented.

Interpretation and Education

Although similar, within the context of this Plan, interpretation and education are slightly different concepts with distinct purposes.

Interpretation creates a greater understanding and appreciation of specific resources or concepts and adds value to the visitor's experience. Interpretation is not merely information, but rather the vehicle to stimulate thought and reflection about our surroundings and our relationship to them. To be most

effective, interpretation speaks in terms that touch the visitor's personal experience, relating new ideas in meaningful ways. At its best, it sparks interest and the desire to learn more.

"Interpretation is information based on revelation... an art that tells a story."

— Freeman Tilden

Education on the other hand, involves communicating information to the public that is necessary for their safe and responsible enjoyment of the area or the protection of resources. This might include for example, information on boating safety, the location of recreation facilities and opportunities, or how to minimize negative impacts on fish or wildlife. Educational messages are clear, concise and targeted. Often they provide information that pertains to broad geographic areas or behaviors; sometimes they focus on specific sites, resources or concerns.

Project Area Description

This plan guides I&E development within a geographic boundary established for the Project by FERC. The Project boundary surrounds the lands and waterbodies that are directly related to operation of the Project's five hydroelectric developments.

Generally, the Project boundary follows the normal high-water line around impoundments created or modified by operation of the dams. In Idaho, the Project boundary follows the Spokane River upstream from Post Falls Dam to Coeur d'Alene Lake, where it encompasses that waterbody, and also follows the shorelines of its tributaries (Coeur d'Alene River, St. Joe River, and St. Maries River) upstream to points where the dam no longer influences water height. In Washington, the boundary associated with the Upper Falls and Monroe Street Dams follows the Spokane River's shoreline upstream through downtown Spokane, and at Nine Mile and Long Lake Dams it includes Nine Mile Reservoir and Lake Spokane.


In addition to these waterbodies, upland areas in the vicinity of the dams and powerhouses are within the Project boundary, as are some other lands closely associated with the Project that are owned by Avista or public agencies. Recreation areas within the boundary include overlooks, picnic areas, trails, boat launches and swimming beaches.

Planning Process

Plan development was initiated soon after the License was issued in June 2009. Planning began with identifying the themes or "messages" that will be communicated. Much of this Plan's thematic content was specified by License articles or identified in settlement agreements.

The planning effort also considered the media that will deliver the messages to the intended audiences. Several media alternatives were assessed for this Plan, and implementation primarily relies on signage, brochures, and web pages.

Many of the I&E efforts relate to areas that provide access to specific resources or recreational activities. As such, many sites were evaluated and some were selected for I&E implementation. Sites were chosen based on their linkage to the theme or the targeted audience. Most of the selected sites are within or immediately adjacent to the Project boundary.



Development of implementation strategies also considered how to

achieve common objectives and best utilize the resources of I&E partners. In many instances, there were similar interests and parallel efforts were already underway. Sharing expertise or other capabilities and coordinating joint measures allowed more efficient and comprehensive I&E implementation.

A draft of this Plan was distributed for a 30-day stakeholder review and comment period in April 2010. Stakeholders included:

- Washington Department of Fish and Wildlife;
- Washington State Parks and Recreation Commission;
- Washington Department of Natural Resources;
- Washington State Historic Preservation Office;
- Idaho Department of Fish and Game;
- Idaho Department of Parks and Recreation;
- Idaho State Historic Preservation Office;
- U.S. Bureau of Land Management; and
- U.S. Fish and Wildlife Service.

In addition to the above entities, Avista sought input and comments from the following recreation management agencies;

- U.S. Forest Service;
- Kootenai County Parks and Waterways; and
- Post Falls Parks and Recreation Department.

¹ In addition to this review, other stakeholder review processes were conducted related to fisheries and aquatic weed management education and outreach measures, per their License requirements.

Copies of agency comments and recommendations, and Avista's responses of how they are accommodated by the Plan, are included in *Appendix B*.

This Plan is an adaptive management plan. To continue to meet its objectives, the Plan will be reviewed and updated as necessary every six years.

Plan Organization

design, etc.).

The Plan focuses on creating I&E implementation measures, which are organized by themes. For each theme, an I&E purpose and sub-themes are presented. This is followed by information about the measures, including where and when they will occur. Additional information, such as resources or partners to assist in implementation, is also included. The intent is to provide sufficient detail to efficiently begin the implementation phase of the I&E (developing content, finalizing

Where an implementation measure relates to specific License requirements, the License article is noted. If the measure is part of a separate program (fisheries or aquatic

program (fisheries or aquatic weed management), that program is also referenced.

A section on media standards is also included to provide guidance on I&E presentation.



I&E Themes and Implementation Measures

Bald Eagles

I&E Purpose

Interpret bald eagle biology, behavior, and habitat needs and inform site visitors about management activities, viewing opportunities, and minimizing their impacts on bald eagles.

Sub-Themes

Eagles are at sites to meet their habitat needs.

- Typically inhabit areas along waterways.
- Eat fish, waterfowl, and small to medium mammals. Kill prey with their talons and use their beaks for tearing flesh, and also scavenge.
- Build their nests in the limbs of tall trees and return to them year-after-year. Nests can reach 5' across, 2' high and weigh 4,000 pounds.

Bald eagle biology.

- Typically survive over 30 years.
- Referred to as "bald" because of the white plumage on its head.
- Can reach flight speeds between 35 and 44 miles per hour.
- One of the largest raptors 32" to 40" long with a wingspan of 6' to 8'. Males smaller than females.
- Often mate for life. The female lays eggs in the spring and after 35 days chicks hatch. If more than one is hatched, usually only the chick that is more aggressive and takes most of the food survives. When food is abundant, both chicks will often survive. At 15 weeks of age, the young permanently leaves the nest.

Bald eagle viewing and current management activities.

- Presence of nearby viewing opportunity.
- Minimize noise and other human disturbance, especially during bald eagle nesting season which generally occurs between late winter and early summer each year.
- Avista conducts annual bald eagle nest surveys and monitors nests for occupancy and productivity.

Audience

Recreation site visitors.

I&E Implementation		
Measure	Location	Date
Bald Eagle I&E Measure Avista will develop and maintain interpretive	Rainey Hill (Coeur d'Alene River)	2011
panels that interpret bald eagle biology, behavior and habitat, and educate the public about management activities and appropriate viewing opportunities.	Q'emiln Park (Post Falls)	2012
viewing opportunities.	Centennial Trail Extension (between Sontag Park and Nine Mile Recreation Area, Lake Spokane)	2011
	Nine Mile Recreation Area (Lake Spokane)	2011
	Long Lake HED, picnic area	2011
	Locations may be added or changed depending bald eagle distribution, management objectives or other factors.	

Additional Notes

License Article 418 (Appendix A) requires bald eagle I&E.

Coordinate review of interpretive panels with wildlife management agencies. Identify the specific locations for signage placement in consultation with wildlife management and site management agencies.

License Article 414 requires a Bald Eagle Management Plan, which establishes a bald eagle monitoring framework.

Fisheries

I&E Purpose

Educate the public about fisheries protection and enhancement measures implemented at the HEDs for wild rainbow trout, westslope cutthroat trout, and bull trout, and measures that can be taken by the public to minimize their impacts on native fish and their habitats.

Sub-Themes

Fisheries protection and enhancement measures and intended results for native trout.

- Avista and its partner agencies are working cooperatively to protect fish habitat and support fish populations.
- Flows from dams are managed to help protect or enhance the fishery.

Actions the public can take to minimize their impact on native fish and their habitats.

- Correctly identify wild rainbow, bull trout, and other fish species.
- Proper trout handling techniques.
- Angling regulations.

Audience

Anglers, shoreline landowners and other members of the public interested in fisheries.

I&E Implementation		
Measure	Location	Date
Fisheries I&E Measure #1 Avista will work with Washington State Parks and Washington State Fish and Wildlife to	Upper Falls Reservoir at two locations along the north shore	2011
develop and maintain signs and bulletin boards along the Spokane River regarding: conservation and protection measures for rainbow (redband) trout, rainbow trout	Monroe Street Bridge on the north and south side	2011
identification, proper trout handling techniques, angling regulations, and management objectives.	Plese Flats Day Use Area on Nine Mile Reservoir	2012
	HWY 291 Boat Launch on Lake Spokane	2012
	Nine Mile Recreation Area on Lake Spokane	2012
Fisheries I & E Measure #2 Avista will work with cooperating agencies to develop a brochure regarding: wild rainbow trout identification, management objectives, angling rules, water quality, protection and conservation of habitat, and proper handling techniques.	 Washington Department of Fish and Wildlife offices Riverside State Park Ranger Stations Other businesses, visitor centers and forums as appropriate 	2010-2011

I&E Implementation		
Measure	Location	Date
Fisheries I&E Measure #3 Avista will develop message points for public service announcements, printed handouts, news releases or other media regarding specific actions and intended results of License measures, including: Spokane River discharge flow management and monitoring, Post Falls Project spawning and emergence flows, and ramping rate evaluation.	 Avista web pages Media outlets Public meetings Other forums as appropriate 	As needed throughout License term
Fisheries I&E Measure #4 Avista will work with the Idaho Department of Fish and Game and agencies to support	Medimont boat launch on the Coeur d'Alene River	2011
the development, maintenance and installation of kiosks, signs, and bulletin boards to educate the public regarding: angling,	Rainy Hill boat launch on Medicine Lake	2011
westslope cutthroat, bull trout and wild rainbow trout, identification, conservation and habitat protection associated with the Post	Shadowy St. Joe Campground on the St. Joe River	2012
Falls HED.	Cataldo Boat Ramp on the Coeur d'Alene River	2011
	Sun-Up Bay boat launch on Coeur d'Alene Lake	2013
	St. Maries City boat launch on the St. Joe River	2014
Fisheries I&E Measure #5 Avista will cooperate with Idaho Fish and Game and other cooperating agencies as appropriate to develop a brochure regarding: Coeur d'Alene Lake trout management objectives, trout identification, and proper trout handling techniques, and angling regulations.	Distributed at visitor centers, agency offices, etc.	2011
Fisheries I&E Measure #6 Avista will develop message points for public service announcements, printed handouts, news releases or other media regarding specific actions and intended results of License measures, including: Coeur d'Alene Lake non-native fish removal program, ramping rate evaluation, and other actions implemented through the Coeur d'Alene Lake Fishery Protection and Enhancement Plan.	 Avista web pages Media outlets Public meetings Other forums as appropriate 	As needed throughout License term

I&E Implementation		
Measure	Location	Date
Fisheries I&E Measure #7 Avista will develop message points for public service announcements, printed handouts, news releases or other media regarding angling enhancements associated with Avista's trout stocking at Upper Falls, Nine Mile Reservoir and Lake Spokane.	 Avista web pages Media outlets Public meetings Other forums as appropriate 	As needed throughout License term

Additional Notes

Fisheries education and outreach measures referenced in this Plan are part of separate, License-required programs. The fisheries I&E measures at Coeur d'Alene Lake are part of an education and outreach program required by License Article 409 (*Appendix A*), which is being implemented independently from this Plan. Similarly, fisheries I&E measures along the Spokane River are part of an education and outreach plan required by License Article 408 (*Appendix A*), which is separate from this Plan. These initiatives will be consulted for the most current information about fishery-specific I&E.

Sign installation and other program implementation will be coordinated with fishery and land management agencies, including Washington Department of Fish and Wildlife, Washington State Parks, and Idaho Fish and Game. Kiosks, signs and bulletin boards at Coeur d'Alene Lake will be owned and managed by Idaho Fish and Game, and manufactured to Idaho Fish and Game specifications and will recognize partnering agencies. Signs and kiosks within Riverside State Park will be manufactured based on specifications set by Washington State Parks and are "standard" for the Spokane River.

Ice Age Floods

I&E Purpose

Interpret geologic events and evidence of ice age floods to site visitors.

Sub-Themes

Ice age flood events (ice dams, glacial Lake Missoula, floods, etc.).

- Southern advancement of continental ice sheets created ice dams that inhibited surface water drainage from north-western Montana.
- Water backed up, forming glacial Lake Missoula.
- Ice dams failed to retain water, releasing catastrophic floods across northern Idaho and Washington State. Floodwaters rushed into and covered sites along Spokane River Valley, along the current route of I-90.
- Ice dam building, refilling of glacial Lake Missoula, ice dam failure, and flood events were repeated many times.

Floods created geological effects that are generally visible as one travels through the region.

- Near Spokane, the waters split, with one arm following the Spokane River to its junction with the Columbia River. The other spills over into the Cheney-Palouse drainage.
- Floodwaters deposited sand, gravel, river rock and giant boulders.
- Flood laid down sand and gravel of the Spokane Rathdrum Aquifer, which lies 50-300 feet beneath the soil and covers more than 325 square miles from the southern part of Lake Pend Oreille to the Little Spokane River. The aquifer provides water to Spokane, Post Falls and Coeur d'Alene.

Audience

Recreation site visitors.

I&E Implementation		
Measure	Location	Date
Ice Age Floods I&E Measure Avista will develop and maintain an interpretive panel that interprets the geological events and results of the ice age floods in the vicinity of Post Falls and Coeur d'Alene Lake.	• Falls Park (Post Falls)	2011

Additional Notes

License Article 418 (*Appendix A*) requires ice age floods I&E.

Avista will coordinate design and installation of panel with the Post Falls Parks and Recreation Department and interested parties.

Water Quality

I&E Purpose

Educate the public about causes and indicators of adverse water quality at Project waterways and about measures they can take to minimize their impacts on water quality.

Sub-Themes

Types and causes of adverse water quality.

- Algae blooms are natural but often exacerbated by nutrient loading from phosphorous-based fertilizers and point and non-point sources. Blooms can be prevalent during warm, low flow periods.
- Introduction and spread of invasive aquatic species, such as Eurasian watermilfoil, disrupts desirable ecological conditions. Invasive aquatic species outcompete and displace native species.

How the public can help improve water quality.

- Inspect and wash boats after loading on trailer to prevent the transport and spread of invasive aquatic species such as Eurasian watermilfoil.
- Eliminate use of phosphorous-based fertilizers on turf near shorelines.
- Reduce the size of shoreline lawns and convert to native vegetation.
- Evaluate efficiencies of septic tanks adjacent to the shoreline.

Audience

Boaters and shoreline property owners, and web site visitors.

I&E Implementation		
Measure	Location	Date
Water Quality I&E Measure #1 Avista will cooperate with other agencies in the development, installation, and maintenance of outreach materials and brochures explaining the problem of invasive aquatic species and how to minimize their infestation.	 Boat launches in the Coeur d'Alene Lake system and Lake Spokane Avista and agency field offices 	2012
Water Quality I&E Measure #2 Avista will develop brochures and other outreach materials pertaining to the effects of excess nutrient loading into a waterbody, and stewardship measures that can reduce nutrient loading and improve the overall health of waterways.	Make available to shoreline property owners and other interested parties	2012

I&E Implementation		
Measure	Location	Date
Water Quality I&E Measure #3 Avista will develop message points for public service announcements, printed handouts, news releases or other media regarding water quality issues and measures to improve overall water quality.	 Avista web pages Media outlets Public meetings Other forums as appropriate 	As needed throughout License term

Additional Notes

Aquatic weed education measures referenced in this Plan are part of separate, License-required programs. Measures to be implemented in the Coeur d'Alene Lake system are included in aquatic weed management plans required by License Article 410 and Appendix D, Condition 7 (*Appendix A*). Similarly, aquatic weed education measures to be implemented for Lake Spokane are part of the Lake Spokane Aquatic Weed Management Program, associated with Appendix B, section 5.3(E)(1) of the license (*Appendix A*). These efforts include many other weed management activities and will be consulted for the most current information about aquatic weed management I&E.

History

I&E Purpose

Interpret the historic and archaeological values associated with the HEDs, including Native American use, settlement by pioneers, and hydropower development, to foster an understanding and appreciation of the area's historic properties.

Sub-Themes

Native American use of the sites and resources.

- Native Americans lived in the area for centuries before the arrival of Euro-Americans.
- Some sites were used for fishing and spiritual purposes.

Early use of the area by pioneers and industries interested in water resources.


- Euro-Americans settled in the area because of the water resources.
- The waterfalls provided a source of energy to power nearby machines.

Development of the sites for electricity generation.

- Beginning in the 1890s, demand for electricity prompted the development of hydroelectric dams and powerhouses.
- Dams and their construction processes were state-of-the-art at the time.
- Dam operators lived and worked within communities at the sites.
- Many hydro structures are included within programs that preserve our historic heritage.

Audience

Recreation site visitors, and web site visitors



I&E Implementation		
Measure	Location	Date
History I&E Measure #1 Avista will develop and maintain interpretive panels that interpret cultural use of the Post Falls dam site, including traditional Native American use, pioneers, early hydropower use, and construction and operation of the dam and powerhouse.	 Falls Park (Post Falls) Q'emiln Park (Post Falls) 	2012
History I&E Measure #2 Avista will develop and maintain interpretive panels that interpret cultural use of the Upper Falls and Monroe Street Dam sites, including traditional Native American use, early hydropower use, and construction and operation of the dams and powerhouses.	 Riverfront Park (Spokane) Huntington Park (Spokane) 	2009 (completed)
History I&E Measure #3 Avista will develop interpretive panels, incorporating historic photographs and information on the engineering, architectural, and hydroelectric significance of the Nine Mile Dam Historic District.	Nine Mile Hydroelectric Power Plant Historic District (Nine Mile Dam)	2011
History I&E Measure #4 Avista will develop and maintain interpretive panels that interpret cultural use of the Long Lake Dam site, including traditional Native American use, early hydropower use, and construction and operation of the dam and powerhouse.	Long Lake Dam Overlook (Long Lake Dam)	2011
History I&E Measure #5 Avista will assist Washington State Parks in the redevelopment of exhibits at the Spokane House Interpretive Center that interpret Native American and fur trader use of the area.	Spokane House (near Nine Mile Dam)	2011

I&E Implementation		
Measure	Location	Date
History I&E Measure #6 Protection of Cultural Resources; Avista will develop brochures and other outreach materials pertaining to the importance of cultural resources to Tribes and other communities, as well as the role of hydro generation and engineering qualities of HEDs, and inappropriate behavior and actions that could harm these resources. Avista will seek input and coordinate with the federal, state, and local land managers, the SHPO, and THPO when selecting the content and design of the educational material when appropriate. Other groups, organizations, and historians may also be of assistance in defining educational materials.	 Project wide Avista web pages 	2011

Additional Notes

License Article 418 (*Appendix A*) requires I&E to improve public awareness of and the need to protect historic properties.

Avista completed I&E development at its Upper Falls and Monroe Street Dams in July 2009. The I&E included five interpretive panels in Riverfront and Huntington Parks that focus on Native American use of the lower falls, early area use by settlers and industry, and development of hydropower resources at the upper and lower falls.

Avista will assist Washington State Parks in the redevelopment of interpretive displays at Spokane House, in coordination with the Historic Properties Management Plan required under License Article 421.

Boating Safety and Regulations

I&E Purpose

Encourage the safe and responsible use of Project waterways by informing and educating boaters about boating safety, boating rules and regulations, and minimizing their impacts on resources and other boaters.

Sub-Themes

Boating basics.

- Be alert and careful when boating—an accident can happen very quickly and unexpectedly. 70% of recreational boating accidents are caused by operator factors such as failure to pay attention, carelessness, recklessness, inexperience, excessive speed, and failure to watch for hazards.
- Always wear a Personal Floatation Device (PFD) or life jacket when you are on the water.
- Don't drink and boat—stay sober while boating; operating a boat under the influence of alcohol or drugs is illegal. A boat operator with a .08 blood alcohol content (equivalent to consuming five beers in one hour for the average 180-lb male) is tentimes more likely to die in a boating accident than an operator with a zero blood alcohol level.
- Make sure you are prepared. Get your boat safety checked by the Coast Guard Auxiliary or the Power Squadron to ensure your boat is safely equipped.
- The environment and boating—discharge of sewage and waste, discharge of trash, oil and other hazardous substances.

Know and follow navigation rules and regulations.

- Take a safe boating course and learn how to safely navigate the waterways—navigation rules, night time navigation, navigation aids and markers, etc.
- Summarize Idaho and Washington boating laws.
- Obey speed limits and "no wake" zones.
- Maintain adequate distance between other watercraft, swimmers, shorelines and docks, etc.
- Report unsafe boaters to the sheriff's departments.

Audience

Boaters (all watercraft types).

I&E Implementation		
Measure	Location	Date
Boating Safety and Regulations I&E Measure Avista will cooperate with Washington State Parks, Idaho Parks and Recreation, and other entities in the development and distribution of information and education materials regarding boating safety and rules and regulations at Project waterways.	 Project-specific boat launches on Project waterways Avista and agency field offices Avista web pages Inland Empire media outlets Public meetings 	2011

Recreation Opportunities

I&E Purpose

Inform the public about recreation activities and facilities associated with Project lands and waterways, to encourage appropriate use and increase enjoyment.

Sub-Themes

The Project offers a variety of recreation opportunities.

- Waterways and adjacent lands provide boating, swimming, angling, picnicking, camping, and trail-related opportunities.
- Recreation sites are managed by Avista and several resource management partners, including: Idaho State Parks and Recreation, Idaho Fish and Wildlife, Washington State Parks, Washington Department of Natural Resources, Bureau of Land Management, Forest Service, and several counties and cities.
- Settings vary from urban to semi-primitive and provide a range of conditions. Choose the opportunity that best meets your needs and have accurate expectations.
- There are many sources of information to help guide recreation use.

Audience

Recreationists.

I&E Implementation		
Measure	Location	Date
Recreation Opportunities I&E Measure #1 Avista will cooperate with agencies in the distribution of maps, brochures and other information and education materials related to recreation opportunities at Project lands and waterways.	Avista and agency field offices	2010
Recreation Opportunities I&E Measure #2	Post Falls Dam	2012
Avista will update and maintain informational signage at its dams about recreation opportunities associated with Project HEDs.	Upper Falls Dam	2009 (completed)
	Monroe Street Dam	2009 (completed)
	Nine Mile Dam	2010
	Long Lake Dam	2010

I&E Implementation		
Measure	Location	Date
Recreation Opportunities I&E Measure #3 Avista will develop and maintain web pages on its Project website that provide information about Project-related recreation opportunities.	Avista website	2011

Media Standards

This Plan relies on interpretive panels, signs, brochures and web pages as vehicles to deliver I&E messages. Media standards help present the messages in a consistent, systematic manner that promotes effective communication and identifies the I&E source.

Because of their small size and the potential limited attention of site visitors, information on interpretive panels and signs must be concise, hitting high points and piquing a reader's

interest. Interpretive panels stimulate an understanding and appreciation of a theme, rather than fully informing the reader with lots of detail.

Avista and its I&E partners already maintain websites that support their communication objectives. Large amounts of information can be housed on a website, and links to other websites are typically available to access other sources of related

information. Web pages can be advertised on signs, brochures, print or radio ads, and other web pages or found by Internet "search engines."

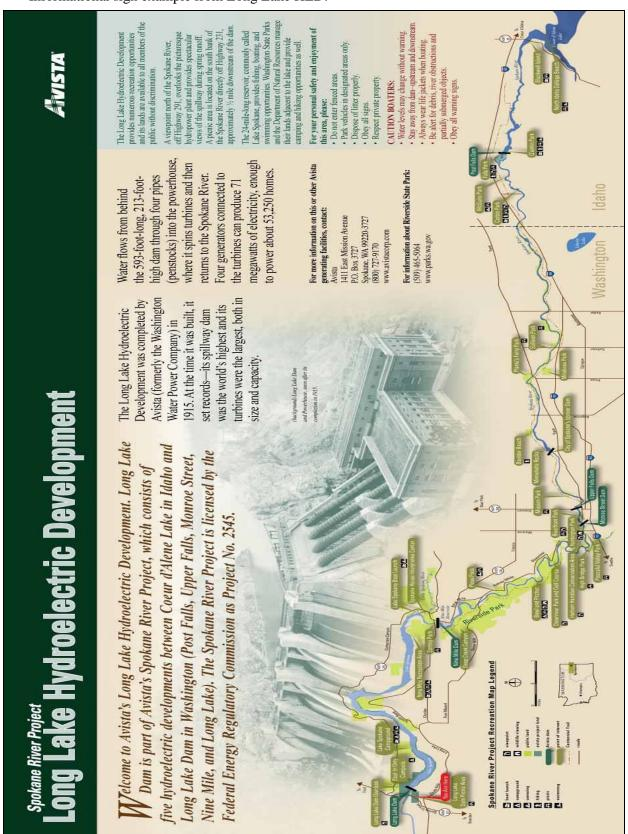
Avista has standardized "branding" guidelines related to color schemes, their logo appearance and placement, and the use of other graphic elements. The guidelines provide a unified communication approach and reinforce Avista's visual identity.

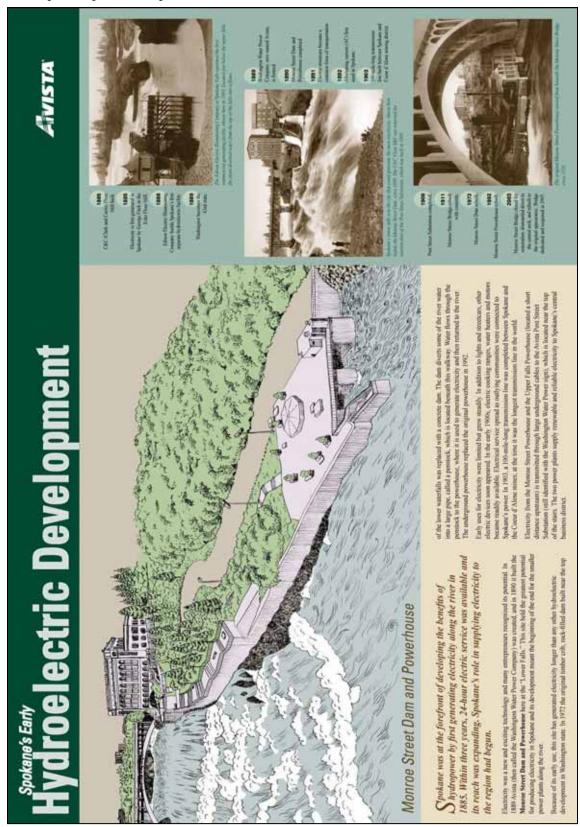



Layer the information. Artwork, graphics and text present information in unravelling layers of complexity. At the primary levels, simple and direct messages must satisfy the casual visitor's curiosity. More detailed information in subsequent levels satisfies those who want to know more.

Interpretive panels or signs located on Avista property or related to Avista facilities, as well as brochures or web pages produced by Avista, are required to follow these branding guidelines.

Many of the signs, kiosks and brochures within the Plan will be produced by Avista's I&E partners, including Washington State Parks and Idaho Fish and Game. These entities also have adopted communication standards that will be followed for exhibits that relate to resources that they manage. Where I&E initiatives are the results of cooperative efforts, the partner entities will be acknowledged through appropriate use and placement of logos.







Appendix A:

FERC License Requirements Related to I&E

The following articles are included in the FERC license for the Spokane River Project (Project No. 2545), issued June 18, 2009.

Article 418. Interpretation and Education Plan. Within one year of license issuance, the licensee shall file for Commission approval an Interpretation and Education Plan. The plan, at a minimum, shall include: (1) a description of interpretive materials informing the public about the Spokane River developments, Post Falls development, and associated environmental resources; (2) a provision for incorporating a bald eagle education and interpretive program; (3) a provision for developing and installing an interpretive display regarding the Ice Age Floods; (4) a provision for incorporating interpretive materials and/or a program to improve public awareness of and the need to protect historic properties; and (5) an implementation schedule.

The licensee shall develop the plan after consultation with the Washington Department of Fish and Wildlife, Washington State Parks and Recreation Commission, Washington Department of Natural Resources, U.S. Fish and Wildlife Service, Idaho Department of Fish and Game, Idaho Department of Parks and Recreation, U.S. Bureau of Land Management, Washington State Historic Preservation Office (SHPO), and the Idaho SHPO. The licensee shall include with the plan documentation of consultation, copies of comments and recommendations on the completed plan after it has been prepared and provided to the entities, and specific descriptions of how the entities' comments are accommodated by the plan. The licensee shall allow a minimum of 30 days for the entities to comment and to make recommendations before filing the plan with the Commission. If the licensee does not adopt a recommendation, the filing shall include the licensee's reasons, based on project-specific information.

The Commission reserves the right to require changes to the plan. The licensee shall not begin implementing the plan until after the Commission notifies the licensee that the plan is approved. Upon Commission approval, the licensee shall implement the plan, including any changes required by the Commission.

Article 408. Spokane River Trout Public Education and Outreach. Within one year of license issuance, the licensee shall file, for Commission approval, a Spokane River rainbow trout fisheries public education and outreach plan, for the purpose of educating the public about protection and enhancement measures implemented at the developments for wild rainbow trout, and measures that can be taken by the public to minimize their impacts on native trout and their habitats. The plan shall include, but not necessarily be limited to:

(1) the specific number of signs and the specific information that will be placed on the signage for the program; (2) the specific locations where the signage will be placed at the Spokane River developments; and (3) the specific details of any other outreach activities that will occur under the program.

The plan shall be developed after consultation with the Washington Department of Fish and Wildlife, Idaho Department of Fish and Game, and the U.S. Fish and Wildlife Service. The licensee shall include with the plan an implementation schedule, documentation of

consultation, copies of recommendations on the completed plan after it has been prepared and provided to the agencies, and specific descriptions of how the agencies' comments are accommodated by the plan. The licensee shall allow a minimum of 30 days for the agencies to comment and to make recommendations before filing the plan with the Commission. If the licensee does not adopt a recommendation, the filing shall include the licensee's reasons, based on project-specific information.

The Commission reserves the right to require changes to the plan. The licensee shall not begin implementing the plan until after the Commission approves it. Upon Commission approval, the licensee shall implement the plan, including any changes required by the Commission.

Article 409. Coeur d'Alene Lake Fisheries Public Education and Outreach. For the purpose of educating the public about fisheries protection and enhancement measures implemented at the Post Falls development, and measures that can be taken by the public to minimize their impacts on native fish and their habitats, the licensee shall incorporate the following provisions for a fishery public education and outreach program into the Fishery Protection and Enhancement Plan required by Appendix A, Condition VII(A): (1) the specific number of signs and the specific information that will be placed on the signage for the outreach program; (2) the specific locations where the signage will be placed at project-affected waters; and (3) the specific details of any other outreach activities that will occur under the program.

In addition to an implementation schedule, the licensee shall include with the plan, documentation of consultation with the Idaho Department of Fish and Game, Coeur d'Alene Indian Tribe, and the U.S. Fish and Wildlife Service; copies of comments and recommendations on the completed plan after it has been prepared and provided to the agencies; and specific descriptions of how the agencies' and tribe's comments are accommodated by the plan. The licensee shall allow a minimum of 30 days for the agencies and tribe to comment and to make recommendations before filing the plan with the Commission. If the licensee does not adopt a recommendation, the filing shall include the licensee's reasons based on project-specific information.

The Commission reserves the right to require changes to the plan. Implementation of the plan and associated schedule shall not begin until the plan and schedule are approved by the Commission. Upon Commission approval, the licensee shall implement the plan and schedule, including any changes required by the Commission.

Article 410. Coeur d'Alene Lake Aquatic Weed Management for Non-tribal Waters. Within one year of license issuance, the licensee shall file, for Commission approval, a Coeur d'Alene Lake aquatic weed management plan for the purpose of providing education, monitoring, and control of aquatic noxious weeds in the Coeur d'Alene Lake basin on non-tribal waters. The plan shall include, but not necessarily be limited to: (1) a provision to establish or expand educational programs with respect to noxious aquatic weeds in non-tribal waters affected by the project; (2) a provision to annually monitor the distribution of noxious aquatic weeds within non-tribal waters affected by the project; and (3) management strategies to help control noxious aquatic weeds as they are identified within non-tribal waters affected by the project.

In addition to an implementation schedule, the licensee shall include with the plan, documentation of consultation with the Idaho Department of Fish and Game and the U.S. Fish and Wildlife Service; copies of comments and recommendations on the completed plan after it has been prepared and provided to the consulted entities; and specific descriptions of how the consulted entities' comments are accommodated by the plan. The licensee shall allow a minimum of 30 days for the consulted entities to comment and to make recommendations before filing the plan with the Commission. If the licensee does not adopt a recommendation, the filing shall include the licensee's reasons based on project-specific information.

The Commission reserves the right to require changes to the plan. Implementation of the plan and associated schedule shall not begin until the plan and schedule are approved by the Commission. Upon Commission approval, the licensee shall implement the plan and schedule, including any changes required by the Commission.

Appendix B, Washington Department of Ecology Certification Conditions under Section 401 of the Federal Clean Water Act, Section 5.3 E. Non–Native Aquatic Invasive Plants. The Licensee shall develop a Lake Spokane Aquatic Weed Management Program in conjunction with FERC, WDFW and Ecology for review and approval within one year of issuance of the FERC license. The Program shall include but not be limited to: 1. Cooperation/Coordination: The development of monitoring plans to identify, design, and implement an agreed upon in-field action to control the spread and occurrence of Eurasian watermilfoil with a primary focus on access sites. The Licensee will also work with the cooperating parties to monitor and control the other existing exotic aquatic weeds and any new exotic aquatic weeds that may become established. This may also include educating the public and area landowners about the threats posed by the spread of aquatic weeds and the appropriate means of limiting their spread or reducing their occurrence.

Appendix D, Conditions filed by the U.S. Department of Interior pursuant to Section 4(e) of the FPA, Condition 7.2. Coeur d'Alene Reservation Aquatic Weed Management.

Within one (1) year of license issuance, the Licensee shall file with the Commission for approval a Coeur d'Alene Indian Reservation Aquatic Weed Management Plan to control exotic and noxious aquatic weeds in waters affected by the Project that are within or immediately adjoining the Reservation. The Plan shall be prepared in collaboration with the Tribe. The Licensee shall submit the Plan to the Secretary for review and approval at least 60 days before filing it with the Commission. When filing the Plan with the Commission, the Licensee shall include documentation of collaboration with the Tribe, and copies of any comments and recommendations from the Tribe. If the Licensee files the Plan with the Commission without first obtaining the Secretary's approval, the Licensee shall include specific reasons for doing so. The Licensee shall implement the Plan upon its approval by the Secretary and the Commission.

The Plan shall provide that the Licensee shall:

1. Conduct surveys annually, or at other appropriate periods if agreed to by the Licensee and the Tribe and approved by the Secretary, using divers, underwater video equipment, or other appropriate technology to identify, assess and map infestation and distribution of exotic and noxious aquatic weeds, such as, but not limited to, Eurasian watermilfoil;

- 2. Formulate management actions, based on results of required surveys, specific to each identified weed for implementation during the following growing season. Management actions shall include, but are not limited to, public awareness and education, appropriate and approved herbicide treatment, diver-operated suction removal, diver hand removal and bottom barriers:
- 3. Provide a schedule for required surveying and implementation of management actions;
- 4. Coordinate Plan actions with management of other resources, including but not limited to effects on cultural resources and properties, terrestrial, aquatic, riparian and wetland habitat, water quality, wildlife, fisheries, recreation, and transport and deposition of heavy metals. Plan actions may be based on a review of relevant case studies and literature, if available, that identify and assess new weed management techniques and proposals appropriate for use on Coeur d'Alene Lake; and
- 5. Develop criteria to measure progress towards control of each identified weed.

Appendix B:

Agency Comments and Avista's Responses

Washington Department of Fish & Wildlife



April 15, 2010

Doug Robison Washington Department of Fish and Wildlife 2315 N. Discovery Place Spokane Valley, WA 99216

RE: Federal Energy Regulatory Commission's Spokane River Project, FERC Project No. 2545; License Article 416 Spokane River Developments Recreation Plan, and License Article 417 Post Falls Development Recreation Plan

Dear Mr. Robison:

On June 18, 2009 the Federal Energy Regulatory Commission (FERC) issued a new license for the Spokane River Hydroelectric Project (Spokane River Project), FERC Project No. 2545. The License contains two articles related to the development of recreation plans. Article 416 requires a recreation plan for enhancements at the Upper Falls, Monroe Street, Nine Mile, and Long Lake Hydroelectric Developments (HEDs). Article 417 requires a recreation plan for enhancements at the Post Falls HED.

The enclosed draft Spokane River Project Recreation Plan (Plan) was developed in accordance with Articles 416 and 417 to address input from the Recreation, Land Use and Aesthetics Work Group during Avista's relicensing process. The intent of Plan is to meet License requirements, facilitate a Project-wide approach to recreation planning, and provide FERC, Avista, and its stakeholders with one primary point-of-reference for recreation resource enhancements.

The two License articles require consultation with the Washington Department of Fish and Wildlife, Idaho Department of Fish and Game, U.S. Fish and Wildlife Service, Washington Department of Natural Resources, Washington State Parks and Recreation Commission, Idaho Department of Parks and Recreation, U.S. Bureau of Land Management, and the Idaho State Historic Preservation Office during the development of the enclosed Plan. Though not required by the License, we are also asking the Post Falls Parks and Recreation Department, Kootenai County Parks and Waterways, and the U.S. Forest Service for comments on the Plan because it includes recreation enhancements that will be completed in cooperation with them.

With this, please review and provide any comments or recommendations on the draft Plan to me by May 16, 2010. After consultation, we are required to submit the Plan to FERC for approval.

If you have any questions regarding the Plan, feel free to call me at (509) 495-4998.

Sincerely.

Elvin "Speed" Fitzhugh

Spokane River License Manager

Enclosure



Region 1 Office: 2315 North Discovery Place, Spokane Valley, WA 99216-1566 (509) 892-1001

May 12, 2010

Mr. Elvin "Speed" Fitzhugh Spokane River License Manager Avista Corporation 1411 E. Mission Ave Spokane, WA 99220-3727

RE: Spokane River Project, FERC Project No. 2545, License Article 418, Spokane River Interpretation and Education Plan

Dear Mr. Fitzhugh,

The Washington Department of Fish and Wildlife (WDFW) has reviewed the Spokane River Interpretation and Education Plan (Plan) and offers the following comments. Article 418 of the FERC License requires Avista to consult with WDFW during development of the Plan.

In the Plan purpose, it stated that the primary objective is to provide interpretation and education (I&E) to inform the public of recreation opportunities and enhance their experiences. No place in this Plan, including the section on fisheries and the section on recreation opportunities, discusses recreational enhancements provided for under Article 405 (Trout Stocking) and Article 406 (Lake Spokane Fishery Enhancement). The annual trout stocking enhancements required in the License will provide significant recreational opportunities for the term of the License and represents a significant effort by Avista. Please include in this Plan specific details on these efforts, including where, how, and the frequency Avista will inform the public about these activities. In addition to locations listed for recreational I&E, the distribution of I&E brochures pertaining to recreational fishing should include (but be not limited to) sporting good stores (e.g. Cabela's and other fishing stores), and all locations fishing licenses are sold. Ideal locations should also include kiosks at reservoir access points. WDFW requests that Avista work with WDFW in the development and distribution of these materials.

On page 6 under the Bald Eagle section, please expand the Fisheries I&E locations for this measure to include areas around Lake Spokane. Currently, there are places around Lake Spokane where bald eagles are known to nest and forage. Appropriate locations include the confluence with the Little Spokane River, the Nine Mile Recreation area, the Department of Natural Resources recreation site, and vista points near Long Lake HED.

In the section on fisheries, measures targeting native trout conservation are referred to as enhancement measures. In our May 7, 2010 letter to Avista addressing the Spokane River Wild Rainbow Trout Public Education and Outreach Plan, we comment on the inappropriate reference to enhancement measures related to native trout conservation. Under the FERC License, the measures for native trout conservation are *mitigation* measures. Please make the appropriate corrections in this section of the Plan. Please modify this section based on revisions made to the Spokane River Wild Rainbow Trout Public Education and Outreach Plan.

On page 9 of the Plan, it states that sign installation and other program implementation will be coordinated with fishery and land management agencies. Please list the relevant agencies and include WDFW.

On page 10 in the Water Quality section, please include information on Zebra and Quagga Mussels, preventative measures, and their potential environmental impacts in reservoirs like those created by the Spokane River Project. For Water Quality I&E measures #1 and 2, please expand distribution to include other appropriate places for this outreach effort and include sporting good stores (e.g. Cabela's), fly shops, community centers, and all locations fishing licenses are sold in the greater Spokane area. In addition, WDFW requests that these types of brochures be included in annual mailings to all Avista customers with homes or businesses located along the Spokane River, both impounded and free-flowing sections of the river.

Thank you for the opportunity to provide comments and recommendations on this Plan. If you have any questions or want to discuss any of our comments, I can be reached at 509-892-1001 x322.

Sincerely,

Doug Robison

Daug Robison

Hydropower Mitigation Coordinator

c: FERC

Washington Department of Fish and Wildlife Comments and Avista Responses

Comment: In the Plan purpose, it stated that the primary objective is to provide interpretation and education (I&E) to inform the public of recreation opportunities and enhance their experiences. No place in this Plan, including the section on fisheries and the section on recreation opportunities, discusses recreational enhancements provided for under Article 405 (Trout Stocking) and Article 406 (Lake Spokane Fishery Enhancement). The annual trout stocking enhancements required in the License will provide significant recreational opportunities for the term of the License and represents a significant effort by Avista. Please include in this Plan specific details on these efforts, including where, how, and the frequency Avista will inform the public about these activities. In addition to locations listed for recreational I&E, the distribution of I&E brochures pertaining to recreational fishing should include (but be not limited to) sporting good stores (e.g. Cabela's and other fishing stores), and all locations fishing licenses are sold. Ideal locations should also include kiosks at reservoir access points. WDFW requests that Avista work with WDFW in the development and distribution of these materials.

Avista Response: Fisheries I&E Measure #7 was added to the Plan, which educates the public about angling enhancements associated with Avista's trout stocking at Upper Falls, Nine Mile Reservoir and Lake Spokane. Information about the stocking will be delivered on Avista's web pages, media outlets, public meetings, and other forums as appropriate, over the course of the License term. Because these strategies will efficiently and adequately reach anglers interested in these fishery resources, providing brochures at all sporting goods stores and fishing licence sale locations is unnecessary and an excessively broad information distribution approach.

Comment: On page 6 under the Bald Eagle section, please expand the Fisheries I&E locations for this measure to include areas around Lake Spokane. Currently, there are places around Lake Spokane where bald eagles are known to nest and forage. Appropriate locations include the confluence with the Little Spokane River, the Nine Mile Recreation area, the Department of Natural Resources recreation site, and vista points near Long Lake HED.

Avista Response: Avista has developed a Bald Eagle Management Plan for the Project, in collaboration with WDFW staff. The Bald Eagle Management Plan is currently being reviewed by FERC and was considered when selecting the location for bald eagle I&E on Lake Spokane. Avista has included two additional locations around Lake Spokane as requested. One on Lake Spokane near Nine Mile Recreation Area and one at the Long Lake Dam Picnic Area. These are the two sites where visitors are most likely to experience bald eagle viewing.

Comment: In the section on fisheries, measures targeting native trout conservation are referred to as enhancement measures. In our May 7, 2010 letter to Avista addressing the Spokane River Wild Rainbow Trout Public Education and Outreach Plan, we comment on the inappropriate reference to enhancement measures related to native trout conservation. Under the FERC License, the measures for native trout conservation are *mitigation* measures. Please make the appropriate corrections in this section of the Plan. Please modify this section based on revisions made to the Spokane River Wild Rainbow Trout Public Education and Outreach Plan.

Avista Response: Per License Article 408, the purpose of the Spokane River Wild Rainbow Trout Fisheries Public Education and Outreach Plan is to educate the public about protection and enhancement measures implemented at the developments. Avista will interpret the various measures that it is implementing to protect and enhance the fishery, once those measures are identified and implemented.

Comment: On page 9 of the Plan, it states that sign installation and other program implementation will be coordinated with fishery and land management agencies. Please list the relevant agencies and include WDFW.

Avista Response: The "Additional Notes" at the end of the Fisheries section was modified to specifically mention Washington Department of Fish and Wildlife, Washington State Parks, and Idaho Fish and Game as fishery and land management agencies that will be involved with sign installation and other program implementation.

Comment: On page 10 in the Water Quality section, please include information on Zebra and Quagga Mussels, preventative measures, and their potential environmental impacts in reservoirs like those created by the Spokane River Project. For Water Quality I&E measures #1 and 2, please expand distribution to include other appropriate places for this outreach effort and include sporting good stores (e.g. Cabela's), fly shops, community centers, and all locations fishing licenses are sold in the greater Spokane area. In addition, WDFW requests that these types of brochures be included in annual mailings to all Avista customers with homes or businesses located along the Spokane River, both impounded and free-flowing sections of the river.

Avista Response: In the Water Quality section, the focus of the measure centers around control of invasive aquatic weeds. The License does not require educational measures regarding Zebra and Quagga Mussels, neither of which are found on the Project. Avista will however cooperate with other entities in their education programs associated with the wide array of invasive species not presently found in the area.

Idaho State Historic Preservation Office



April 15, 2010

Suzi Pengilly Idaho State Historic Preservation Office 210 Main Street Boise, ID 83702

RE: Federal Energy Regulatory Commission's Spokane River Project, FERC Project No. 2545; License Article 416 Spokane River Developments Recreation Plan, and License Article 417 Post Falls Development Recreation Plan

Dear Ms. Pengilly:

On June 18, 2009 the Federal Energy Regulatory Commission (FERC) issued a new license for the Spokane River Hydroelectric Project (Spokane River Project), FERC Project No. 2545. The License contains two articles related to the development of recreation plans. Article 416 requires a recreation plan for enhancements at the Upper Falls, Monroe Street, Nine Mile, and Long Lake Hydroelectric Developments (HEDs). Article 417 requires a recreation plan for enhancements at the Post Falls HED.

The enclosed draft Spokane River Project Recreation Plan (Plan) was developed in accordance with Articles 416 and 417 to address input from the Recreation, Land Use and Aesthetics Work Group during Avista's relicensing process. The intent of Plan is to meet License requirements, facilitate a Project-wide approach to recreation planning, and provide FERC, Avista, and its stakeholders with one primary point-of-reference for recreation resource enhancements.

The two License articles require consultation with the Washington Department of Fish and Wildlife, Idaho Department of Fish and Game, U.S. Fish and Wildlife Service, Washington Department of Natural Resources, Washington State Parks and Recreation Commission, Idaho Department of Parks and Recreation, U.S. Bureau of Land Management, and the Idaho State Historic Preservation Office during the development of the enclosed Plan. Though not required by the License, we are also asking the Post Falls Parks and Recreation Department, Kootenai County Parks and Waterways, and the U.S. Forest Service for comments on the Plan because it includes recreation enhancements that will be completed in cooperation with them.

With this, please review and provide any comments or recommendations on the draft Plan to me by May 16, 2010. After consultation, we are required to submit the Plan to FERC for approval.

If you have any questions regarding the Plan, feel free to call me at (509) 495-4998.

Sincerely,

Elvin "Speed" Fitzhugh

Spokane River License Manager



April 23, 2010

Elvin "Speed" Fitzhugh Spokane River License Manager Avista P.O. Box 3727 Spokane WA 99220-3727

Preserving the past, Enriching the future

Our mission: to preserve and promote Idaho's cultural heritage.

www.idahohistorv.net

C.L. "Butch" Otter Governor of Idaho

Janet L. Gallimore **Executive Director**

2205 Old Penitentiary Road Boise, Idaho 83712-8250 Office: (208) 334-2682

Fax: (208) 334-2774

Membership and Fund Development 2205 Old Penitentiary Road Boise, Idaho 83712-8250 Office: (208) 514-2310 Fax: (208) 334-2774

Archaeological Survey of Idaho 210 Main Street Boise, Idaho 83702-7264 Office: (208) 334-3847 Fax: (208) 334-2775

Historical Museum and Education Programs 610 North Julia Davis Drive Boise, Idaho 83702-7695 Office: (208) 334-2120 Fax: (208) 334-4059

Historic Preservation Office Boise, Idaho 83702-7264 Office: (208) 334-386) Fax: (208) 334-2775

Old Penitentiary and Historic Sites 2445 Old Penitentiary Road Boise, Idaho 83712-8254 Office: (208) 334-2844

- Franklin Historic Site

Fax: (208) 334-3225

- Pierce Courthouse Rock Creek Station &
- Stricker Homesite

Public Archives and Research Library 2205 Old Penitentiary Road Boise, Idaho 83712-8250 Office: (208) 334-3356 Fux: (208) 334-3198 Public Archives

- Research Library - Oral History

North Idaho Office 112 W. Fourth Street, Saite 7 Moscow, ID 83843 Office: (208) 882-1540 Fax: (208) 882-1763

RE: FERC Spokane River Interpretation and Education Plan

Dear Mr. Fitzhugh:

Thank you for the opportunity to review the historical interpretation proposed in the Interpretation and Education Plan for the Spokane River Project. We are pleased that interpretive panels will be installed in Falls Park and Q'emiln Park in Post Falls. We were surprised, however, that these are the only panels on history planned for the entire Post Falls project area. We would like to see additional panels describing local and tribal history on the St. Joe and Coeur d'Alene rivers and around Lake Coeur d'Alene. These could be placed at recreation sites alongside panels describing fisheries and boating, etc.. Panels at Heyburn State Park may also be appropriate.

We appreciate your cooperation. If you have any questions about our comments, please feel free to contact me at 208-334-3847, ext. 107.

Sincerely,

Susan Pengilly Deputy SHPO and Compliance Coordinator

Cc: Toni Pessemier, Avista



The Idaho State Historical Society is an Equal Opportunity Employer.

Idaho State Historic Preservation Office Comments and Avista Responses

Comment: We are pleased that interpretive panels will be installed in Falls Park and Q'emiln Park in Post Falls. We were surprised, however, that these were the only panels on history planned for the entire Post Falls project area. We would like to see additional panels describing local and tribal history on the St. Joe and Coeur d'Alene rivers and around Lake Coeur d'Alene. These could be placed at recreation sites alongside panels describing fisheries and boating, etc. Panels at Heyburn State Park may also be appropriate.

Avista Response: Avista's Historical I&E in the Plan is focused on geographic areas within the Project boundary, which is established by the License. At Post Falls' Q'emiln and Falls Parks, located near the dam, I&E efforts are more concentrated and focused on history.

Additionally, Avista has entered in to settlement agreements with the U.S. Forest Service, Bureau of Land Management, Idaho State Parks and Recreation (IDPR), Kootenai County Parks and Waterways, City of Coeur d'Alene and City of Post Falls Parks and Recreation Departments, that address public recreation, including interpretive facilities where appropriate. These agreements are not part of the FERC License, and therefore the facilities associated with these are not included in the Project's Recreation or I&E Plans. This plan was created in consultation with numerous recreation and land management agencies; many have developed and are currently operating under previously developed agency interpretive plans, specifically designed with themes for the properties they manage. This plan complements interpretive measures and components that stakeholders /agencies already have in place or are working towards on the St. Joe, St. Maries, Coeur D'Alene River and Coeur d'Alene Lake area. The settlement agreements allow each agency to decide how they wish to incorporate and implement interpretive measures on their property.

In regard to interpretive signs at Heyburn State Park, part of Avista's settlement agreement with IDPR states that Avista will cooperate with IDPR in the development of an oasis along the Trail of the Coeur d'Alene's in Heyburn State Park, which may include interpretive displays depicting the park, tribal history, the lake and/or wildlife.

Washington State Parks and Recreation



April 15, 2010

Tom Ernsberger Washington State Parks and Recreation 270 9th St., N.E., Suite 200 East Wenatchee, WA 98802

RE: Federal Energy Regulatory Commission's Spokane River Project, FERC Project No. 2545; License Article 416 Spokane River Developments Recreation Plan, and License Article 417 Post Falls Development Recreation Plan

Dear Mr. Ernsberger:

On June 18, 2009 the Federal Energy Regulatory Commission (FERC) issued a new license for the Spokane River Hydroelectric Project (Spokane River Project), FERC Project No. 2545. The License contains two articles related to the development of recreation plans. Article 416 requires a recreation plan for enhancements at the Upper Falls, Monroe Street, Nine Mile, and Long Lake Hydroelectric Developments (HEDs). Article 417 requires a recreation plan for enhancements at the Post Falls HED.

The enclosed draft Spokane River Project Recreation Plan (Plan) was developed in accordance with Articles 416 and 417 to address input from the Recreation, Land Use and Aesthetics Work Group during Avista's relicensing process. The intent of Plan is to meet License requirements, facilitate a Project-wide approach to recreation planning, and provide FERC, Avista, and its stakeholders with one primary point-of-reference for recreation resource enhancements.

The two License articles require consultation with the Washington Department of Fish and Wildlife, Idaho Department of Fish and Game, U.S. Fish and Wildlife Service, Washington Department of Natural Resources, Washington State Parks and Recreation Commission, Idaho Department of Parks and Recreation, U.S. Bureau of Land Management, and the Idaho State Historic Preservation Office during the development of the enclosed Plan. Though not required by the License, we are also asking the Post Falls Parks and Recreation Department, Kootenai County Parks and Waterways, and the U.S. Forest Service for comments on the Plan because it includes recreation enhancements that will be completed in cooperation with them.

With this, please review and provide any comments or recommendations on the draft Plan to me by May 16, 2010. After consultation, we are required to submit the Plan to FERC for approval.

If you have any questions regarding the Plan, feel free to call me at (509) 495-4998.

Sincerely,

Elvin "Speed" Fitzhugh

Spokane River License Manager

Speed Fitzburgh





WASHINGTON STATE PARKS AND RECREATION COMMISSION

EASTERN REGION HEADQUARTERS • OPERATIONS DIVISION

270 9th Street NE, Suite 200 • East Wenatchee, WA 98802 • (509) 665-4319
Washington Telecommunication Relay Service (TDD) 800-833-6388

May 6, 2010

Elvin "Speed" Fitzhugh Project Manager, Land Use & Aesthetics Avista Utilities P.O. Box 3727 Spokane, WA 99220-3727

Dear Speed,

Thank you for the opportunity to review the Land Use Management Plan, the Interpretation and Education Plan, and the Recreation Plan for the Spokane River Project.

After reviewing these plans, Washington State Parks and Recreation Commission agrees with and supports the general statements in each. We look forward to working with you on the specifics of each plan as it relates to Washington State Parks.

I did have two comments regarding the plans. First, on page 13 of the Interpretation and Education plan, measure 3 has an incomplete sentence. I believe it should read, "AVISTA will develop and maintain..." My second comment is in regards to the Land Use Management Plan, section 6.2.2.6. I believe from experience that \$5,000 is not nearly enough to accomplish the amount of work stated in the plan.

Thank you again for the opportunity to comment on these plans. Please feel free to contact me if further explanation is desired.

Sincerely,

Thu W Ex Tom Ernsberger,

Region Operations Manager

Cc:

Riverside State Park

File

Washington State Parks and Recreation Commission Comments and Avista Responses

Comment: After reviewing the plans, Washington State Parks and Recreation Commission agrees with and support the general statements in each. We look forward to working with you on the specifics of each plan as it relates to Washington State Parks.

Comment: I did have two comments regarding the plans. First on page 13 of the Interpretation and Education Plan, measure 3 has an incomplete sentence. I believe it should read, "Avista will develop and maintain." My second comment is in regards to the Land Use Management Plan.

Avista Response: The sentence has been corrected. Avista will address Washington State Parks second comment in Appendix C (Agency Comments) of the Land Use Management Plan.

U.S. Bureau of Land Management



April 15, 2010

Brian White U.S. Bureau of Land Management 3815 Schreiber Way Coeur d'Alene, ID 83815

RE: Federal Energy Regulatory Commission's Spokane River Project, FERC Project No. 2545; License Article 416 Spokane River Developments Recreation Plan, and License Article 417 Post Falls Development Recreation Plan

Dear Mr. White:

On June 18, 2009 the Federal Energy Regulatory Commission (FERC) issued a new license for the Spokane River Hydroelectric Project (Spokane River Project), FERC Project No. 2545. The License contains two articles related to the development of recreation plans. Article 416 requires a recreation plan for enhancements at the Upper Falls, Monroe Street, Nine Mile, and Long Lake Hydroelectric Developments (HEDs). Article 417 requires a recreation plan for enhancements at the Post Falls HED.

The enclosed draft Spokane River Project Recreation Plan (Plan) was developed in accordance with Articles 416 and 417 to address input from the Recreation, Land Use and Aesthetics Work Group during Avista's relicensing process. The intent of Plan is to meet License requirements, facilitate a Project-wide approach to recreation planning, and provide FERC, Avista, and its stakeholders with one primary point-of-reference for recreation resource enhancements.

The two License articles require consultation with the Washington Department of Fish and Wildlife, Idaho Department of Fish and Game, U.S. Fish and Wildlife Service, Washington Department of Natural Resources, Washington State Parks and Recreation Commission, Idaho Department of Parks and Recreation, U.S. Bureau of Land Management, and the Idaho State Historic Preservation Office during the development of the enclosed Plan. Though not required by the License, we are also asking the Post Falls Parks and Recreation Department, Kootenai County Parks and Waterways, and the U.S. Forest Service for comments on the Plan because it includes recreation enhancements that will be completed in cooperation with them.

With this, please review and provide any comments or recommendations on the draft Plan to me by May 16, 2010. After consultation, we are required to submit the Plan to FERC for approval.

If you have any questions regarding the Plan, feel free to call me at (509) 495-4998.

Sincerely.

Elvin "Speed" Fitzhugh

Spokane River License Manager



United States Department of the Interior BUREAU OF LAND MANAGEMENT Coeur d'Alene Field Office 3815 Schreiber Way Coeur d'Alene, Idaho 83815



In Reply Refer To: 1372 (IDC010)

MAY 6 2010

Avista Corporation Attn: Elvin "Speed" Fitzhugh P.O. Box 3727 Spokane, WA 99220-3727

Dear Mr. Fitzhugh:

Thank you for the opportunity to comment on the Spokane River Interpretation and Education Plan (Plan). Brian White, Outdoor Recreation Planner, has reviewed the document in detail and has provided the following comments.

The annual BLM Eagle Watch is a major educational and interpretive event for our Field Office. It has been conducted for the last eighteen years in late December at our Mineral Ridge Boat Launch and Mineral Ridge Scenic Area, and has drawn visitors from around the nation and the world. The BLM sets up a travel trailer, interpretive displays, mounted raptor specimens, and high-powered spotting scopes for the public to enjoy during the event. The BLM will continue to utilize funding from its independent relicensing Agreement with Avista to improve public experiences at this event which supports the bald eagle component of the Plan.

Our wildlife biologist, Carrie Hugo, recommended some specific edits to the Bald Eagle section of the Plan on p. 5 as follows. Please add *italicized/bolded* text.

- "Eat fish, waterfowl, and small to medium mammals. Kill prey with their talons and use their beaks for tearing flesh, and also scavenge."
- "Often mate for life. The female lays eggs in the spring and after 35 days chicks hatch.
 If more than one is hatched, usually only the chick that is more aggressive and takes most of the food survives. When food is abundant, both chicks will often survive. At 15 weeks of age, the young permanently leaves the nest."

Ms. Hugo is also interested in reviewing the Bald Eagle Management Plan that will be produced as part of the Project.

The BLM will also be supporting the Fisheries section of the plan at the Huckleberry campground upriver on the St. Joe by continuing to provide angler and fishery information to the public there.

Although the campground is removed from the Project, there are inherent ecological links between recreational fishing activity and fishery health at all points along the river system. Huckleberry campground serves as a starting point for many fishermen using the St. Joe river system, and annually sees over 17,000 visitors. BLM will continue to provide fisheries information at the kiosks at that site which will improve public identification of sensitive/threatened native species as well as giving them a better understanding of fisheries theme within the Plan.

I recommend Measure #1 in the water quality section (p. 10-11) be moved up to 2011 from 2012 due to the high level of publicity devoted to this issue and public confusion regarding the new invasive species sticker required with boat registrations. This is a very timely issue to address within the region and appropriate information and education are the most critical components in controlling the spread of invasive species into North Idaho waters.

The plan as drafted is concise and appropriately addresses pertinent components of the relicensing for FERC Project No. 2545.

Please contact Brian White at (208) 769-5031 regarding issues pertinent to this Plan.

Sincerely,

Kurt Paylat

Acting Field Manager

U.S. Bureau of Land Management Comments and Avista's Responses

Comment: The annual BLM Eagle Watch is a major educational and interpretive event for our field office. It has been conducted for the last eighteen years in late December at our Mineral Ridge boat Launch and Mineral Ridge Scenic Area, and has drawn visitors from around the nation and world. The BLM sets up a travel trailer, interpretive displays, mounted raptor specimens, and high-powered spotting scopes for the public to enjoy during the event. The BLM will continue to utilize funding from its independent relicensing Agreement with Avista to improve public experiences at this event which supports the bald eagle component of the Plan.

Avista Response: We look forward to working with the BLM through our side agreement as they implement this project.

Comment: Our wildlife biologists, Carrie Hugo, recommended some specific edits to the Bald Eagle section of the Plan on p. 5 as follows. Please add italicized /bolded text.

- 1."Eat fish, waterfowl, and small to medium mammals. Kill prey with their talons and use their beaks for tearing flesh, *and also scavenge*."
- 2. "Often mate for life. The females lay eggs in the spring and after 35 days chicks hatch. If more than one is hatched, usually only the chick that is more aggressive and takes most of the food survives. *When food is abundant, both chicks will often survive*. At 15 weeks of age, the young permanently leaves the nest"

Avista Response: The requested language has been added to the bald eagle section of the plan.

Comment: Ms. Hugo is interested in reviewing the Bald Eagle Management Plan that will be produced as part of the Project.

Avista Response: Avista was required to submit the Plan to USFWS, IDFG and WDFW for review and comment, then submit it to FERC for approval. As such, we have already submitted it, however would be more than happy to share it once we get it back from FERC.

Comment: The BLM will also be supporting the Fisheries section of the plan at the Huckleberry campground upriver from the St. Joe by continuing to provide angler and fishery information to the public there. Although the campground is removed from the Project, there are inherent ecological links between recreational fishing activity and fishery health at all points along the river system. Huckleberry campground serves as a starting point for many fishermen using the St. Joe river system, and annually sees over 17,000 visitors. BLM will continue to provide fisheries information at the kiosks at the site which will improve public identification of sensitive/threatened native species as well as giving them a better understanding of fisheries theme within the Plan.

Avista Response: We look forward to working with the BLM through our side agreement as they implement this project.

Comment: I recommend Measure #1 in the water quality section (p.10 -11) be moved up to 2011 from 2012 due to the level of publicity devoted to this issue and public confusion regarding

the new invasive species sticker required with boat registrations. This is a very timely issue to address within the region and appropriate information and education are the most critical components in controlling the spread of invasive species in to North Idaho waters.

Avista Response: Measure #1's implementation date will be moved to 2011 as requested. Please note, this measure focuses on invasive aquatic weeds and is not an educational measure for the State of Idaho Department of Agriculture's Boat registration inspection program.



April 15, 2010

Mark Miller U.S. Fish and Wildlife Service 11103 E. Montgomery Drive, Suite 2 Spokane, WA 99206

RE: Federal Energy Regulatory Commission's Spokane River Project, FERC Project No. 2545; License Article 416 Spokane River Developments Recreation Plan, and License Article 417 Post Falls Development Recreation Plan

Dear Mr. Miller:

On June 18, 2009 the Federal Energy Regulatory Commission (FERC) issued a new license for the Spokane River Hydroelectric Project (Spokane River Project), FERC Project No. 2545. The License contains two articles related to the development of recreation plans. Article 416 requires a recreation plan for enhancements at the Upper Falls, Monroe Street, Nine Mile, and Long Lake Hydroelectric Developments (HEDs). Article 417 requires a recreation plan for enhancements at the Post Falls HED.

The enclosed draft Spokane River Project Recreation Plan (Plan) was developed in accordance with Articles 416 and 417 to address input from the Recreation, Land Use and Aesthetics Work Group during Avista's relicensing process. The intent of Plan is to meet License requirements, facilitate a Project-wide approach to recreation planning, and provide FERC, Avista, and its stakeholders with one primary point-of-reference for recreation resource enhancements.

The two License articles require consultation with the Washington Department of Fish and Wildlife, Idaho Department of Fish and Game, U.S. Fish and Wildlife Service, Washington Department of Natural Resources, Washington State Parks and Recreation Commission, Idaho Department of Parks and Recreation, U.S. Bureau of Land Management, and the Idaho State Historic Preservation Office during the development of the enclosed Plan. Though not required by the License, we are also asking the Post Falls Parks and Recreation Department, Kootenai County Parks and Waterways, and the U.S. Forest Service for comments on the Plan because it includes recreation enhancements that will be completed in cooperation with them.

With this, please review and provide any comments or recommendations on the draft Plan to me by May 16, 2010. After consultation, we are required to submit the Plan to FERC for approval.

If you have any questions regarding the Plan, feel free to call me at (509) 495-4998.

Sincerely

Elvin "Speed" Fitzhugh

Spokane River License Manager



United States Department of the Interior



FISH AND WILDLIFE SERVICE

Eastern Washington Field Office 11103 East Montgomery Drive Spokane, Washington 99206

May 11, 2010

Elvin "Speed" Fitzhugh Spokane River License Manager Avista Utilities 1411 E. Mission Ave Spokane, WA 99252

Subject: Spokane River Hydroelectric Project (FERC No. 2545), Spokane River Interpretation and Education Plan (FERC Article No. 418), Reference No. 14420-2010-CPA-0010 (File No. 503.0005)

Dear Mr. Fitzhugh:

This letter comprises the U.S. Fish and Wildlife Service's (Service) response to your April 13, 2010, letter and attached Spokane River Interpretation and Education Plan (Plan) pertaining to Avista's Spokane River Hydroelectric Project (Project) in Idaho and Washington. The Plan dated April 2010, was prepared by Avista by to comply with the Federal Energy Regulatory Commission's (FERC) License Article No. 418.

We are providing the following comments and recommendations for your consideration during the preparation of the final Plan.

- Page 5, I&E Themes and Implementation Measures, Bald Eagles, Bald Eagle Viewing
 and Current Management Activities, Bullet 2: "Minimize noise and other human
 disturbance." To provide additional information to the viewing public, we recommend
 that you modify this statement in the following manner. "Minimize noise and other
 human disturbance especially during bald eagle nesting season which generally occurs
 between late winter and early summer each year."
- Page 6, I&E Themes and Implementation Measures, Bald Eagles, I&E Implementation
 (Table). We recommend that you place additional information signage at the Long Lake
 HED, due to the occurrence of incidents where bald eagles have been disturbed and/or
 injured in that area.

In addition, the Service has or intends to submit comments on the following License Articles directly related to the subject Plan:

- <u>FERC Article 408. Spokane River Trout Public Education and Outreach.</u> By letter dated May 11, 2010, the Service indicated it would defer to the Idaho Department of Fish and Game (IDFG) and the Washington Department of Fish and Wildlife (WDFW) to assist Avista in implementing this License Article. This is based on the experience and ongoing efforts of these two resource managers implementing similar fish and wildlife resource information and education programs.
- FERC Article 409, Coeur d'Alene Lake Fisheries Public Education and Outreach: By letter dated March 26, 2010, the Service indicated it will defer to the IDFG to assist Avista in implementing this License Article. This is based on experience and ongoing efforts of IDFG implementing similar fish and wildlife resource information and education programs.
- <u>FERC Article 410, Coeur d'Alene Lake Aquatic Weed Management for Non-tribal Waters</u>: The Service intends to provide comments and recommendations on this License Article in a subsequent letter.

Thank you for the opportunity to provide our comments and recommendations on the subject Plan. We look forward to working with your staff to implement the Plan during the course of the new license. If you have any questions, please contact Rick Donaldson of our Spokane Office at 509-893-8009.

Sincerely,

Assistant Project Leader

Mark S. Wille

cc:

IDFG, CdA (Corsi) WDFW, Spokane (Robison)

U.S Fish and Wildlife Service Comments and Avista's Responses

Comment: Page 5, I &E Themes and Implementation Measures, Bald Eagles, Bald Eagle Viewing and Current Management Activities Bullet 2: "Minimize noise and other human disturbance." To provide additional information to the viewing public, we recommend that you modify this statement in the following manner. "Minimize noise and other human disturbance especially during bald eagle nesting season which generally occurs between late winter and early summer each year."

Avista Response: The I & E Plan has been modified to include the request.

Comment: Page 6, I & E Themes and Implementation Measures, Bald Eagles, I & E Implementation (Table). We recommend that you place additional information signage at the Long Lake HED, due to the occurrence of incidents where bald eagles have been disturbed and/or injured in that area.

Avista Response: Additional bald eagle interpretive signs will be placed at the Nine Mile Recreation Area (previously Nine Mile Resort) and at the Long Lake Dam Picnic Area.

Idaho Department of Parks and Recreation



April 13, 2010

David White Idaho Department of Parks and Recreation North Region Service Center 2885 Kathleen Ave., Suite 1 Coeur d'Alene, ID 83815

RE: Federal Energy Regulatory Commission's Spokane River Project, (FERC Project No. 2545) License Article 418 Spokane River Interpretation and Education Plan

Dear David:

On June 18, 2009 the Federal Energy Regulatory Commission (FERC) issued a new license for the Spokane River Hydroelectric Project, FERC Project No. 2545. Article 418 of the License directs Avista to develop and implement a Spokane River Interpretation and Education Plan.

The enclosed draft Spokane River Interpretation and Education (Plan) was developed in accordance with Article 418. The intent of the Plan is to meet License requirements, facilitate a Project-wide approach to interpretation and education, and provide FERC, Avista, and its stakeholders with one primary point-of-reference for Project related interpretation and education measures.

The FERC License requires Avista to consult with the Idaho Department of Fish and Game, Idaho Department of Parks and Recreation, Idaho State Historic Preservation Office, U.S. Fish and Wildlife Service, U.S. Bureau of Land Management, Washington Department of Fish and Wildlife, Washington State Parks and Recreation Commission, Washington Department of Natural Resources and the Washington State Historic Preservation Office, during the development of the enclosed Plan. Though not required by the License, we are also asking the Post Falls Parks and Recreation Department, Kootenai County Parks and Waterways, and the U.S. Forest Service for comments on the Plan because it includes efforts that will involve them.

With this, please review and provide any comments or recommendations on the draft Plan to me by May 13, 2010. After consultation, we are required to submit the Plan to FERC for approval. If you have any questions regarding the Plan, feel free to call me at (509) 495-4998, or Rene' Wiley at (509) 495-2919.

Sincerely,

Elvin "Speed" Fitzhugh

Spokane River License Manager

Speed Fitzburgh



C. L. "Butch" Otter governor

Nancy C. Merrill director

> David M. Ricks deputy director

IDAHO PARK AND RECREATION BOARD

> Steve Klatt region one

Randal F. Rice region two

Ernest J. Lombard region three

Latham Williams region four

Jean S. McDevitt region five

Douglas A. Hancey region six

IDAHO DEPARTMENT OF PARKS AND RECREATION

north region service center 2885 kathleen avenue- suite #1 coeur d'alene, idaho 83815

(208) 769-1511

fax (208) 769-1418

www.parksandrecreation.idaho.gov



May 10, 2010

Elvin "Speed" Fitzhugh Spokane River License Manager AVISTA Utilities 1411 East Mission MSC-1 P.O. Box 3727 Spokane, WA. 99220-3727

Dear Speed,

As requested in your letters dated April 13 and 15, 2010, the Idaho Department of Parks and Recreation (IDPR) reviewed both the Spokane River Draft Recreation Plan and the Spokane River Draft I&E Plan. Both documents address all items identified in the following settlement agreement – Agreement Concerning Recreational Sites on Lands Owned or Administered by the Idaho Department of Park and Recreation, or by the Idaho Department of Fish and Game Within or Adjacent to the Post Falls Hydroelectric Project. Consequently, IDPR does not have any comments or recommendations on either of the plans.

If you need additional information, please let me know.

Thanks for the opportunity to review and comment.

Sincerely,

David E. White North Region Manager

Ce: David Ricks, Deputy Director

Randall Butt, Farragut/CdA Parkway State Park Manager

Ron Hise, Heyburn State Park Manager

Idaho Department of Parks and Recreation Comments and Avista's Responses

Comment: As requested in your letters dated April 13 and 15, 2010, The Idaho Department of Parks and Recreation (IDPR) reviewed both the Spokane River Draft Recreation Plan and the Spokane River Draft I & E Plan. Both documents address all items identified in the following settlement agreement – Agreement Concerning Recreational Sites on Lands Owned or Administered by the Idaho Department of Parks and Recreation, or by the Idaho Fish and Game Within or Adjacent to the Post Falls Hydroelectric Project. Consequently, IDPR does not have any comments or recommendations on either of the plans.

Avista Response: We appreciate the positive relationship that we have with IDPR and look forward to working with IDPR in the future.

The following agencies did not submit comments to the Plan:

- Washington Department of Natural Resources
- Washington State Historic Preservation Office
- Idaho Department of Fish and Game
- U.S. Forest Service
- Kootenai County Parks and Recreation
- Post Falls Parks and Recreation Department

Washington Department of Natural Resources



April 13, 2010

Brett Walker Department of Natural Resources 225 S. Silke Road Colville, WA 99114

RE: Federal Energy Regulatory Commission's Spokane River Project, (FERC Project No. 2545) License Article 418 Spokane River Interpretation and Education Plan

Dear Brett:

On June 18, 2009 the Federal Energy Regulatory Commission (FERC) issued a new license for the Spokane River Hydroelectric Project, FERC Project No. 2545. Article 418 of the License directs Avista to develop and implement a Spokane River Interpretation and Education Plan.

The enclosed draft Spokane River Interpretation and Education (Plan) was developed in accordance with Article 418. The intent of the Plan is to meet License requirements, facilitate a Project-wide approach to interpretation and education, and provide FERC, Avista, and its stakeholders with one primary point-of-reference for Project related interpretation and education measures.

The FERC License requires Avista to consult with the Idaho Department of Fish and Game, Idaho Department of Parks and Recreation, Idaho State Historic Preservation Office, U.S. Fish and Wildlife Service, U.S. Bureau of Land Management, Washington Department of Fish and Wildlife, Washington State Parks and Recreation Commission, Washington Department of Natural Resources and the Washington State Historic Preservation Office, during the development of the enclosed Plan. Though not required by the License, we are also asking the Post Falls Parks and Recreation Department, Kootenai County Parks and Waterways, and the U.S. Forest Service for comments on the Plan because it includes efforts that will involve them.

With this, please review and provide any comments or recommendations on the draft Plan to me by May 13, 2010. After consultation, we are required to submit the Plan to FERC for approval. If you have any questions regarding the Plan, feel free to call me at (509) 495-4998, or Rene' Wiley at (509) 495-2919.

Sincerely,

Elvin "Speed" Fitzhugh

Speed Fitchings

Spokane River License Manager

Washington State Historic Preservation Office



April 13, 2010

Rob Whitlam Washington State Historic Preservation Office 1063 South Capitol Way Suite 106 Olympia, WA 98501

RE: Federal Energy Regulatory Commission's Spokane River Project, (FERC Project No. 2545) License Article 418 Spokane River Interpretation and Education Plan

Dear Rob:

On June 18, 2009 the Federal Energy Regulatory Commission (FERC) issued a new license for the Spokane River Hydroelectric Project, FERC Project No. 2545. Article 418 of the License directs Avista to develop and implement a Spokane River Interpretation and Education Plan.

The enclosed draft Spokane River Interpretation and Education (Plan) was developed in accordance with Article 418. The intent of the Plan is to meet License requirements, facilitate a Project-wide approach to interpretation and education, and provide FERC, Avista, and its stakeholders with one primary point-of-reference for Project related interpretation and education measures.

The FERC License requires Avista to consult with the Idaho Department of Fish and Game, Idaho Department of Parks and Recreation, Idaho State Historic Preservation Office, U.S. Fish and Wildlife Service, U.S. Bureau of Land Management, Washington Department of Fish and Wildlife, Washington State Parks and Recreation Commission, Washington Department of Natural Resources and the Washington State Historic Preservation Office, during the development of the enclosed Plan. Though not required by the License, we are also asking the Post Falls Parks and Recreation Department, Kootenai County Parks and Waterways, and the U.S. Forest Service for comments on the Plan because it includes efforts that will involve them.

With this, please review and provide any comments or recommendations on the draft Plan to me by May 13, 2010. After consultation, we are required to submit the Plan to FERC for approval. If you have any questions regarding the Plan, feel free to call me at (509) 495-4998, or Rene' Wiley at (509) 495-2919.

Sincerely.

Elvin "Speed" Fitzhugh

Spokane River License Manager

Speed Fitzburgh

Idaho Department of Fish and Game



April 13, 2010

Bryan Helmich Idaho Fish & Game 2885 W. Kathleen Ave. Coeur d'Alene, ID 83815

RE: Federal Energy Regulatory Commission's Spokane River Project, (FERC Project No. 2545) License Article 418 Spokane River Interpretation and Education Plan

Dear Bryan:

On June 18, 2009 the Federal Energy Regulatory Commission (FERC) issued a new license for the Spokane River Hydroelectric Project, FERC Project No. 2545. Article 418 of the License directs Avista to develop and implement a Spokane River Interpretation and Education Plan.

The enclosed draft Spokane River Interpretation and Education (Plan) was developed in accordance with Article 418. The intent of the Plan is to meet License requirements, facilitate a Project-wide approach to interpretation and education, and provide FERC, Avista, and its stakeholders with one primary point-of-reference for Project related interpretation and education measures.

The FERC License requires Avista to consult with the Idaho Department of Fish and Game, Idaho Department of Parks and Recreation, Idaho State Historic Preservation Office, U.S. Fish and Wildlife Service, U.S. Bureau of Land Management, Washington Department of Fish and Wildlife, Washington State Parks and Recreation Commission, Washington Department of Natural Resources and the Washington State Historic Preservation Office, during the development of the enclosed Plan. Though not required by the License, we are also asking the Post Falls Parks and Recreation Department, Kootenai County Parks and Waterways, and the U.S. Forest Service for comments on the Plan because it includes efforts that will involve them.

With this, please review and provide any comments or recommendations on the draft Plan to me by May 13, 2010. After consultation, we are required to submit the Plan to FERC for approval. If you have any questions regarding the Plan, feel free to call me at (509) 495-4998, or Rene' Wiley at (509) 495-2919.

Sincerely,

Elvin "Speed" Fitzhugh

Speed Fitzburgh

Spokane River License Manager

U.S. Forest Service



April 13, 2010

Claire Pitner US Forest Service Forest Supervisor's Office 3815 Schreiber Way Coeur d'Alene, ID 83815-8363

RE: Federal Energy Regulatory Commission's Spokane River Project, (FERC Project No. 2545) License Article 418 Spokane River Interpretation and Education Plan

Dear Claire:

On June 18, 2009 the Federal Energy Regulatory Commission (FERC) issued a new license for the Spokane River Hydroelectric Project, FERC Project No. 2545. Article 418 of the License directs Avista to develop and implement a Spokane River Interpretation and Education Plan.

The enclosed draft Spokane River Interpretation and Education (Plan) was developed in accordance with Article 418. The intent of the Plan is to meet License requirements, facilitate a Project-wide approach to interpretation and education, and provide FERC, Avista, and its stakeholders with one primary point-of-reference for Project related interpretation and education measures.

The FERC License requires Avista to consult with the Idaho Department of Fish and Game, Idaho Department of Parks and Recreation, Idaho State Historic Preservation Office, U.S. Fish and Wildlife Service, U.S. Bureau of Land Management, Washington Department of Fish and Wildlife, Washington State Parks and Recreation Commission, Washington Department of Natural Resources and the Washington State Historic Preservation Office, during the development of the enclosed Plan. Though not required by the License, we are also asking the Post Falls Parks and Recreation Department, Kootenai County Parks and Waterways, and the U.S. Forest Service for comments on the Plan because it includes efforts that will involve them.

With this, please review and provide any comments or recommendations on the draft Plan to me by May 13, 2010. After consultation, we are required to submit the Plan to FERC for approval. If you have any questions regarding the Plan, feel free to call me at (509) 495-4998, or Rene' Wiley at (509) 495-2919.

Sincerely,

Elvin "Speed" Fitzhugh

Speed Fitzburgh

Spokane River License Manager



April 13, 2010

Kent Wellner US Forest Service Forest Supervisor's Office 3815 Schreiber Way Coeur d'Alene, ID 83815-8363

RE: Federal Energy Regulatory Commission's Spokane River Project, (FERC Project No. 2545) License Article 418 Spokane River Interpretation and Education Plan

Dear Kent:

On June 18, 2009 the Federal Energy Regulatory Commission (FERC) issued a new license for the Spokane River Hydroelectric Project, FERC Project No. 2545. Article 418 of the License directs Avista to develop and implement a Spokane River Interpretation and Education Plan.

The enclosed draft Spokane River Interpretation and Education (Plan) was developed in accordance with Article 418. The intent of the Plan is to meet License requirements, facilitate a Project-wide approach to interpretation and education, and provide FERC, Avista, and its stakeholders with one primary point-of-reference for Project related interpretation and education measures.

The FERC License requires Avista to consult with the Idaho Department of Fish and Game, Idaho Department of Parks and Recreation, Idaho State Historic Preservation Office, U.S. Fish and Wildlife Service, U.S. Bureau of Land Management, Washington Department of Fish and Wildlife, Washington State Parks and Recreation Commission, Washington Department of Natural Resources and the Washington State Historic Preservation Office, during the development of the enclosed Plan. Though not required by the License, we are also asking the Post Falls Parks and Recreation Department, Kootenai County Parks and Waterways, and the U.S. Forest Service for comments on the Plan because it includes efforts that will involve them.

With this, please review and provide any comments or recommendations on the draft Plan to me by May 13, 2010. After consultation, we are required to submit the Plan to FERC for approval. If you have any questions regarding the Plan, feel free to call me at (509) 495-4998, or Rene' Wiley at (509) 495-2919.

Sincerely,

Elvin "Speed" Fitzhugh

Speed Fitzburgh

Spokane River License Manager

Kootenai County Parks and Waterways



April 13, 2010

Nick Snyder Kootenai County Parks and Waterways 10905 N. Ramsey Road Hayden, ID 83835

RE: Federal Energy Regulatory Commission's Spokane River Project, (FERC Project No. 2545) License Article 418 Spokane River Interpretation and Education Plan

Dear Nick:

On June 18, 2009 the Federal Energy Regulatory Commission (FERC) issued a new license for the Spokane River Hydroelectric Project, FERC Project No. 2545. Article 418 of the License directs Avista to develop and implement a Spokane River Interpretation and Education Plan.

The enclosed draft Spokane River Interpretation and Education (Plan) was developed in accordance with Article 418. The intent of the Plan is to meet License requirements, facilitate a Project-wide approach to interpretation and education, and provide FERC, Avista, and its stakeholders with one primary point-of-reference for Project related interpretation and education measures.

The FERC License requires Avista to consult with the Idaho Department of Fish and Game, Idaho Department of Parks and Recreation, Idaho State Historic Preservation Office, U.S. Fish and Wildlife Service, U.S. Bureau of Land Management, Washington Department of Fish and Wildlife, Washington State Parks and Recreation Commission, Washington Department of Natural Resources and the Washington State Historic Preservation Office, during the development of the enclosed Plan. Though not required by the License, we are also asking the Post Falls Parks and Recreation Department, Kootenai County Parks and Waterways, and the U.S. Forest Service for comments on the Plan because it includes efforts that will involve them.

With this, please review and provide any comments or recommendations on the draft Plan to me by May 13, 2010. After consultation, we are required to submit the Plan to FERC for approval. If you have any questions regarding the Plan, feel free to call me at (509) 495-4998, or Rene' Wiley at (509) 495-2919.

Sincerely,

Elvin "Speed" Fitzhugh

Speed Fitzburgh

Spokane River License Manager

Post Falls Parks and Recreation



April 13, 2010

Dave Fair Post Falls Parks and Recreation 408 N. Spokane St. Post Falls, ID 83854

RE: Federal Energy Regulatory Commission's Spokane River Project, (FERC Project No. 2545) License Article 418 Spokane River Interpretation and Education Plan

Dear Dave:

On June 18, 2009 the Federal Energy Regulatory Commission (FERC) issued a new license for the Spokane River Hydroelectric Project, FERC Project No. 2545. Article 418 of the License directs Avista to develop and implement a Spokane River Interpretation and Education Plan.

The enclosed draft Spokane River Interpretation and Education (Plan) was developed in accordance with Article 418. The intent of the Plan is to meet License requirements, facilitate a Project-wide approach to interpretation and education, and provide FERC, Avista, and its stakeholders with one primary point-of-reference for Project related interpretation and education measures.

The FERC License requires Avista to consult with the Idaho Department of Fish and Game, Idaho Department of Parks and Recreation, Idaho State Historic Preservation Office, U.S. Fish and Wildlife Service, U.S. Bureau of Land Management, Washington Department of Fish and Wildlife, Washington State Parks and Recreation Commission, Washington Department of Natural Resources and the Washington State Historic Preservation Office, during the development of the enclosed Plan. Though not required by the License, we are also asking the Post Falls Parks and Recreation Department, Kootenai County Parks and Waterways, and the U.S. Forest Service for comments on the Plan because it includes efforts that will involve them.

With this, please review and provide any comments or recommendations on the draft Plan to me by May 13, 2010. After consultation, we are required to submit the Plan to FERC for approval. If you have any questions regarding the Plan, feel free to call me at (509) 495-4998, or Rene' Wiley at (509) 495-2919.

Sincerely,

Elvin "Speed" Fitzhugh

Speed Fitchigh

Spokane River License Manager