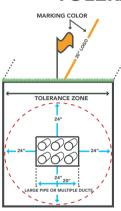
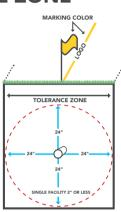


... Means any operation, including the installation of signs, in which earth, rock, or other materials on or below the ground is moved or displaced.

## **TOLERANCE ZONE**





RED

Electric Power Lines, Cables, Conduit & Lightning Cables

YELLOW

Gas, Oil, Steam, Petoleum or Gaseous Materials

ORANGE

Communication, Alarm or Signal Lines, Cables or Conduit

BLUE

Potable Water

GREEN

Sewers and Drain Lines

**PURPLE** 

Non-Potable Water: Reclaimed Water, Irrigation and Slurry Lines

PINK


Temporary Survey Markings

WHITE

Proposed Excavation

## Safe Excavation

We want everyone to be safe



	, <u> </u>
2 □	Call 811 for a locate ticket. Make sure
	the company who is doing the digging
	is on the locate.

**1** Pre mark your dig area in white.

- 3 Have you waited two full business days for the locates?
- **4** □ Verify the locate description matches the excavation project. Keep locate ticket on hand as verification all utilities have responded.
- **5** □ Reasonable Accuracy means location, within 24 inches, of the outside lateral dimensions.
- **6** □ Use of hand tools or other non-invasive methods in the accuracy zone.
- 7 Are you maintaining the locate marks? Means 45 calendar day period after notice.
- 8 ☐ Call 911 and the utility owner if a gas line is damaged and gas is escaping. If nicked call the utility owner.

  N-2716\_OR (02-19)